### **Appendix 5B**

# Mining exploration entity or oil and gas exploration entity quarterly cash flow report

#### Name of entity

	. 15		
Ac	ActivEX Limited		
AE	BN	Quarter ended ("current quarter")	
11	113 452 896	31 March 2025	

Con	solidated statement of cash flows	Current quarter \$A'000	Year to date (9 months) \$A'000
1.	Cash flows from operating activities		
1.1	Receipts from customers	-	-
1.2	Payments for		
	(a) exploration & evaluation	-	-
	(b) development	-	-
	(c) production	-	-
	(d) staff costs	(64)	(182)
	(e) administration and corporate costs	(83)	(232)
1.3	Dividends received (see note 3)	-	-
1.4	Interest received	-	-
1.5	Interest and other costs of finance paid	-	-
1.6	Income taxes paid	-	-
1.7	Government grants and tax incentives	-	-
1.8	Other (provide details if material)	-	5
1.9	Net cash from / (used in) operating activities	(147)	(409)

2.	Ca	sh flows from investing activities		
2.1	Pay	yments to acquire or for:		
	(a)	entities	-	
	(b)	tenements	-	
	(c)	property, plant and equipment	-	
	(d)	exploration & evaluation	(42)	(600
	(e)	investments	-	
	(f)	other non-current assets	-	

Cons	solidated statement of cash flows	Current quarter \$A'000	Year to date (9 months) \$A'000
2.2	Proceeds from the disposal of:		
	(a) entities	-	-
	(b) tenements	500	1,490
	(c) property, plant and equipment	-	-
	(d) investments	-	-
	(e) other non-current assets	-	-
2.3	Cash flows from loans to other entities	-	-
2.4	Dividends received (see note 3)	-	-
2.5	Other (adjustment to opening balance as a result of disposal of a subsidiary)	(14)	(14)
2.6	Net cash from / (used in) investing activities	444	876

3.	Cash flows from financing activities		
3.1	Proceeds from issues of equity securities (excluding convertible debt securities)	-	-
3.2	Proceeds from issue of convertible debt securities	-	-
3.3	Proceeds from exercise of options	-	-
3.4	Transaction costs related to issues of equity securities or convertible debt securities	-	-
3.5	Proceeds from borrowings	-	-
3.6	Repayment of borrowings	(350)	(350)
3.7	Transaction costs related to loans and borrowings	-	-
3.8	Dividends paid	-	-
3.9	Other (Share Buy Back)	-	-
3.10	Net cash from / (used in) financing activities	(350)	(350)

4.	Net increase / (decrease) in cash and cash equivalents for the period		
4.1	Cash and cash equivalents at beginning of period	223	53
4.2	Net cash from / (used in) operating activities (item 1.9 above)	(147)	(409)
4.3	Net cash from / (used in) investing activities (item 2.6 above)	444	876
4.4	Net cash from / (used in) financing activities (item 3.10 above)	(350)	(350)

Page 2

Con	solidated statement of cash flows	Current quarter \$A'000	Year to date (9 months) \$A'000
4.5	Effect of movement in exchange rates on cash held	-	-
4.6	Cash and cash equivalents at end of period	170	170

5.	Reconciliation of cash and cash equivalents at the end of the quarter (as shown in the consolidated statement of cash flows) to the related items in the accounts	Current quarter \$A'000	Previous quarter \$A'000
5.1	Bank balances	170	223
5.2	Call deposits	-	-
5.3	Bank overdrafts	-	-
5.4	Other (provide details)	-	-
5.5	Cash and cash equivalents at end of quarter (should equal item 4.6 above)	170	223

6.	Payments to related parties of the entity and their associates	Current quarter \$A'000
6.1	Aggregate amount of payments to related parties and their associates included in item 1	40*
6.2	Aggregate amount of payments to related parties and their associates included in item 2	-
	f any amounts are shown in items 6.1 or 6.2, your quarterly activity report must include ation for, such payments.	a description of, and an

<sup>\*</sup> Fees for Executive Director and Non-Executive Director

7.	Financing facilities  Note: the term "facility" includes all forms of financing arrangements available to the entity.  Add notes as necessary for an understanding of the sources of finance available to the entity.	Total facility amount at quarter end \$A'000	Amount drawn at quarter end \$A'000
7.1	Loan facilities	5,000	1,806
7.2	Credit standby arrangements	-	-
7.3	Other (please specify)	-	-
7.4	Total financing facilities	5,000	1,806
7.5	Unused financing facilities available at qu	arter end	3,194

7.6 Include in the box below a description of each facility above, including the lender, interest rate, maturity date and whether it is secured or unsecured. If any additional financing facilities have been entered into or are proposed to be entered into after quarter end, include a note providing details of those facilities as well.

On 17 July 2019, the Company entered into a loan facility agreement with Star Diamond Developments Limited ("Star Diamond") pursuant to which Star Diamond would provide up to \$2 million unsecured standby facility ("SD Facility") to the Company at an interest rate of 12% per annum maturing on 31 December 2021. The SD Facility was subsequently increased to \$5 million and the maturity date was extended to 30 April 2026.

8.	Estimated cash available for future operating activities	\$A'000
8.1	Net cash from / (used in) operating activities (item 1.9)	(147)
8.2	(Payments for exploration & evaluation classified as investing activities) (item 2.1(d))	(42)
8.3	Total relevant outgoings (item 8.1 + item 8.2)	(189)
8.4	Cash and cash equivalents at quarter end (item 4.6)	170
8.5	Unused finance facilities available at quarter end (item 7.5)	3,194
8.6	Total available funding (item 8.4 + item 8.5)	3,364
8.7	Estimated quarters of funding available (item 8.6 divided by item 8.3)	17.80

Note: if the entity has reported positive relevant outgoings (ie a net cash inflow) in item 8.3, answer item 8.7 as "N/A". Otherwise, a figure for the estimated quarters of funding available must be included in item 8.7.

8.8 If item 8.7 is less than 2 quarters, please provide answers to the following questions:

N/A

8.8.1 Does the entity expect that it will continue to have the current level of net operating cash flows for the time being and, if not, why not?

Answer:		: N/A
8.8.2		Has the entity taken any steps, or does it propose to take any steps, to raise further cash to fund its operations and, if so, what are those steps and how likely does it believe that they will be successful?

Answer:

8.8.3	Does the entity expect to be able to continue its operations and to meet its business objectives and, if so, on what basis?
Answer	: N/A
Note: wh	ere item 8.7 is less than 2 quarters, all of questions 8.8.1, 8.8.2 and 8.8.3 above must be answered.

#### **Compliance statement**

- 1 This statement has been prepared in accordance with accounting standards and policies which comply with Listing Rule 19.11A.
- 2 This statement gives a true and fair view of the matters disclosed.

Date:	28 April 2025
Authorised by:	By the Board of ActivEX Limited
rationioca by	(Name of body or officer authorising release – see note 4)

#### Notes

- 1. This quarterly cash flow report and the accompanying activity report provide a basis for informing the market about the entity's activities for the past quarter, how they have been financed and the effect this has had on its cash position. An entity that wishes to disclose additional information over and above the minimum required under the Listing Rules is encouraged to do so.
- If this quarterly cash flow report has been prepared in accordance with Australian Accounting Standards, the definitions in, and provisions of, AASB 6: Exploration for and Evaluation of Mineral Resources and AASB 107: Statement of Cash Flows apply to this report. If this quarterly cash flow report has been prepared in accordance with other accounting standards agreed by ASX pursuant to Listing Rule 19.11A, the corresponding equivalent standards apply to this report.
- 3. Dividends received may be classified either as cash flows from operating activities or cash flows from investing activities, depending on the accounting policy of the entity.
- 4. If this report has been authorised for release to the market by your board of directors, you can insert here: "By the board". If it has been authorised for release to the market by a committee of your board of directors, you can insert here: "By the [name of board committee eg Audit and Risk Committee]". If it has been authorised for release to the market by a disclosure committee, you can insert here: "By the Disclosure Committee".
- 5. If this report has been authorised for release to the market by your board of directors and you wish to hold yourself out as complying with recommendation 4.2 of the ASX Corporate Governance Council's *Corporate Governance Principles and Recommendations*, the board should have received a declaration from its CEO and CFO that, in their opinion, the financial records of the entity have been properly maintained, that this report complies with the appropriate accounting standards and gives a true and fair view of the cash flows of the entity, and that their opinion has been formed on the basis of a sound system of risk management and internal control which is operating effectively.



#### ASX Code: AIV

#### **Issued Capital**

215,502,577 ordinary shares (AIV)

#### Market Capitalisation

\$1.94M (23rd April 2025, \$0.009)

#### **Directors**

Min Yang (Chairman, NED) Mark Derriman (Managing Director) Geoff Baker (NED) Dongmei Ye (NED)

#### About ActivEX

ActivEX Limited is at the forefront of mineral exploration, committed to uncovering high-value mineral resources.

With a steadfast dedication to sustainability and innovation, ActivEX aims to deliver enduring value for its shareholders and positively impact the communities in which it operates.

Suite 2, 3B Macquarie Street Sydney, NSW 2000

admin@activex.com.au www.activex.com.au

Phone +61 (02) 9251 9088

ABN 11 113 452 896

#### **ACTIVITIES REPORT QUARTER ENDED 31 MARCH 2025**

Gold and critical minerals explorer ActivEX Limited (ASX: AIV) ("ActivEX" or "the Company") provides the following summary of activities undertaken during the quarter ended 31 March 2025. See **Figure 1** for the location of the AIV's Queensland projects.

#### **Summary and Highlights**

#### **Exploration Highlights**

#### Doonkuna Rare Earth Elements (REE) Project

- Doonkuna Tenement Application (EPM 29159) accepted by the Queensland Department of Natural Resources and Mines
- Exploration targeting REE mineralisation within the Westgrove Ironstone Member
- Historical drill cuttings to be analysed using ActivEX's in-house pXRF instrument
- Ongoing efforts to expand tenure across the broader Westgrove Ironstone corridor

At Doonkuna, the Queensland Department of Natural Resources and Mines has accepted the Company's Exploration Permit for Minerals (EPM 29159), targeting the Westgrove Ironstone Member—an Early Triassic ferruginous unit considered highly prospective for REE mineralisation. While awaiting formal grant, the Company has commenced early-stage work, including the review of historical seismic data and gas exploration drillholes. Archived cuttings will be scanned using ActivEX's in-house pXRF analyser. The Company is also assessing additional tenure opportunities to strengthen its footprint across the Westgrove corridor.

#### Aramac Rare Earth Elements (REE) Project

- Total Seismic engaged to assist with interpretation of historical seismic and deep gas exploration data
- Notices of Entry (NOEs) signed with key landholders; fieldwork planned for June– July 2025
- Awaiting outcome of CEI funding application for proposed airborne geophysical survey

At Aramac, ActivEX has engaged Total Seismic to interpret legacy seismic and drilling datasets, complementing pXRF scanning of historical drill cuttings. Notices of Entry (NOEs) have been signed with all key landholders, with fieldwork scheduled for June–July 2025. The Company is also awaiting a decision on its Cooperative Exploration Initiative (CEI) funding application to support a proposed aeromagnetic and radiometric survey aimed at refining exploration targets.

ActivEX remains committed to advancing both projects and will provide further updates as exploration progresses.





#### **CORPORATE**

#### **FINANCIAL**

As of 31 March 2025, the Company had \$170,000 in cash. During the quarter, the Company repaid \$350,000 of loan and has a remaining \$3.2 million available loan facility from the \$5 million facility granted by Star Diamond Developments Limited.

As required pursuant to section 6 of the Company's Appendix 5B, during the quarter, the Company paid \$40,000 to related parties which represents director fees paid to Executive and Non-Executive Directors.



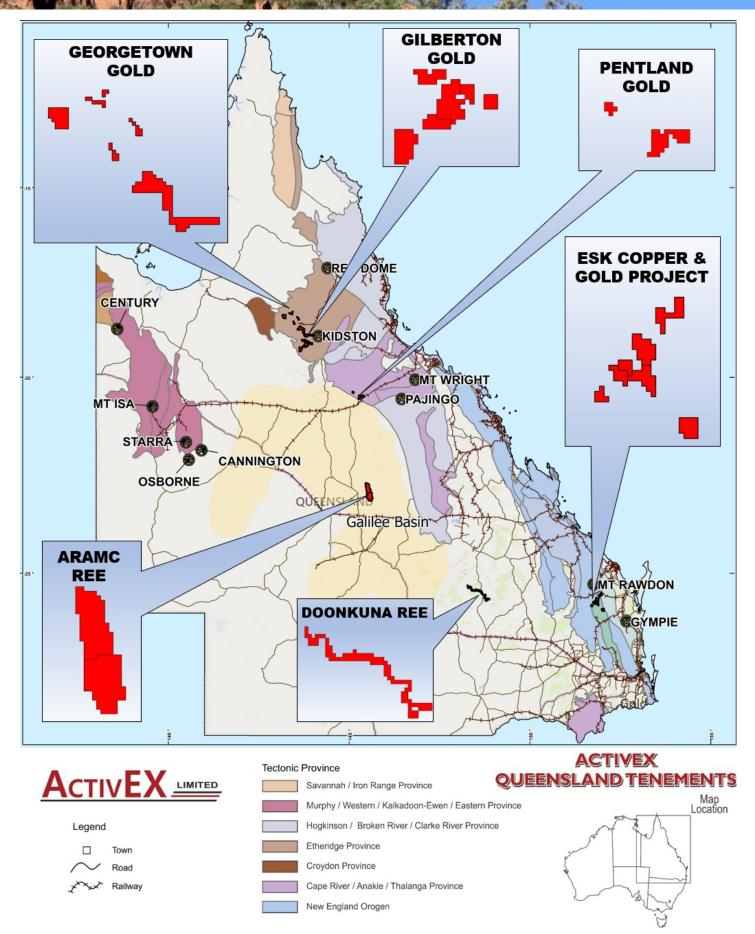


Figure 1. ActivEX Limited Queensland Projects and tenements.



#### **OPERATIONS**

#### GILBERTON GOLD PROJECT - North Queensland

(EPMs 18615, 18623, 26232 and 26307 - JV with Gilberton Gold Pty Ltd)

#### **Background Summary and Highlights**

The Gilberton Gold Project is situated in the Georgetown Province in northeast Queensland, approximately 300km west-northwest of Townsville (**Figure 1**). The Project consists of EPMs 18615, 18623, 26232 and 26307, which comprise a total of 143 sub-blocks and encompass an area of 370km<sup>2</sup>.

The Project is located in an area which is prospective for a number of metals and a wide range of deposit styles. The world-class Kidston breccia hosted Au-Ag deposit occurs in similar geological terrain approximately 50km to the northeast.

The Mt Hogan gold deposit is the largest historical gold producer in the Gilberton district at 74,930oz. The deposit is located 18 km northeast of Gilberton Homestead and is hosted in the Devonian age Mt Hogan Granite (Figure 2). The granite pluton is an irregular horseshoe shape in outcrop, 7kms in diameter and has intruded Proterozoic metasediments and mafic intrusives of the Robertson River Subgroup. The granite is composed of green grey (sericite chlorite altered) to pink (fresh), medium to coarse-grained, equigranular, sparsely porphyritic and biotite adamellite. Northern outcrops of the granite appear to comprise less fractionated (more mafic) phases within the intrusion compared to the southern margin of the intrusion. Permo-Carboniferous rhyolite and andesite dykes have been mapped immediately north of the Mt Hogan gold deposit Drilling at Mt Hogan suggests the southern contact between granite and the surrounding metasediment is near vertical. There has been no activity in the quarter

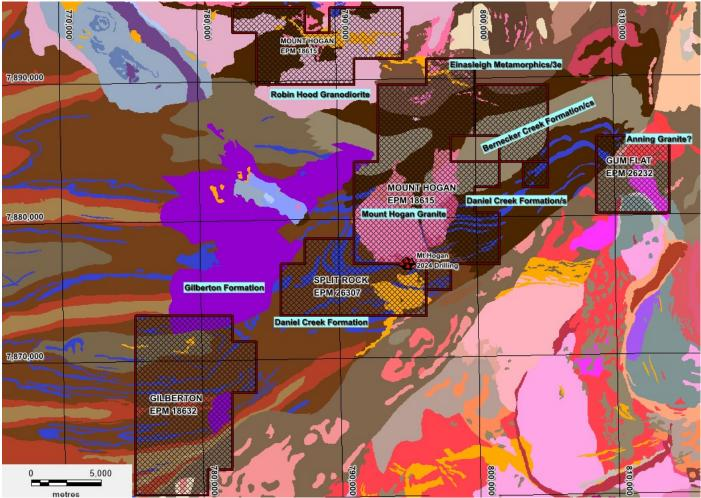


Figure 2 ActivEX Limited Gilberton Gold Project.

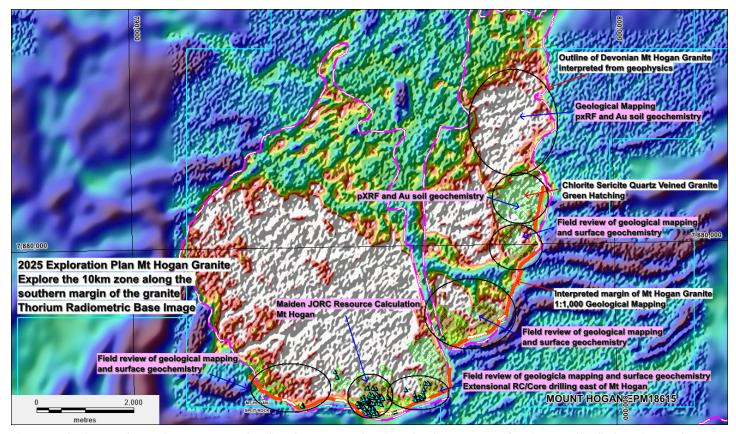


Gold mineralisation is concentrated around the southeastern margin of the Mt Hogan Granite and consists of a set of stacked, shallow, southwest dipping (10-20°) mesothermal quartz-sulphide veins. The veins are composed of medium-grained, euhedral buck quartz crystals that have been brecciated and recrystallised by later movement of the vein structures. The cores of the veins are often filled with sulphide. The lenticular veins are enveloped by an alteration halo of sericite (proximal), chlorite and epidote (distal) and appear to have developed in tensional openings produced by north-easterly thrusting. Continued movement along structures after vein formation has deformed and folded some veins Individual veins reach up to 60cm in thickness but are generally thinner (10 – 20cm). Face sampling within the Mt Hogan open pit returned assays to 40.5g/t Au and 138 g/t Ag.

The grade distribution is directly proportional to the sulphide (especially pyrite:5-20%) content of the vein. The presence of minor base metal sulphides is a good indicator of high-grade ore. The silver-to-gold ratio is generally 1.1:1. The depth or weathering is approximately 30m with no well-defined oxide, transition of sulphide zones.

There are four main types of gold mineralisation:

- Massive sulphide with quartz veining (footwall lode)
- 2. Quartz veining with fresh to oxidized sulphides
- 3. Quartz veining with sulphides and jasper
- 4. Disseminated pyrite in granite



**Figure 3** Thorium Radiometric Base Image detailing the 2025 Exploration Plan for Mt Hogan Granite, specifically focusing on the 10km zone along the southern margin of the granite.

2/3B Macquarie Street 5 (ASX: AIV)
Sydney, NSW 2000 www.activex.com.au



#### **Drilling Highlights:**

- AMHRC075: 5m @ 13 g/t Au, including 1m @ 50 g/t Au.
- AMHRC058: 1m @ 17.15 g/t Au.
- AMHRC062: 1m @ 11.85 g/t Au and 1m @ 7.35 g/t Au.
- AMHRC067: 1m @ 12.9 g/t Au and 1m @ 13.95 g/t Au.

#### Key Highlights:

- The Company successfully completed a 2,416m RC drilling program at the historic Mt Hogan Gold Mine, marking a significant milestone in its exploration journey (Figures 2 & 3).
- Exceptional high-grade gold intercepts were confirmed across multiple zones (Figure 4).
- Average drilling depth: 115m, with a maximum depth of 185m.
- HQ core drilling, set to commence in 2025, will provide metallurgical samples, structural insights, and specific gravity measurements.
- Auriferous lodes, dipping southwest (~20°), consist of stacked mesothermal quartz-sulphide veins with robust gold and silver grades.

Detailed assay results and geological interpretations are illustrated in Sections M3 and M4 (Figures 5 & 6).

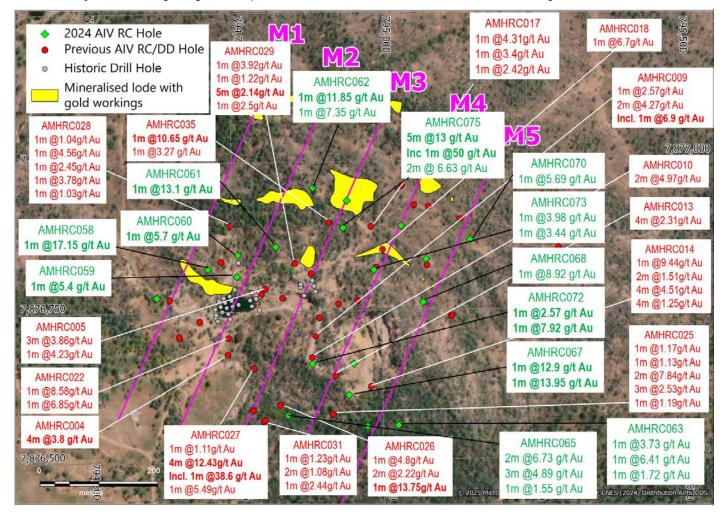


Figure 4 Mt Hogan Drilling Plan View.

THE WALL



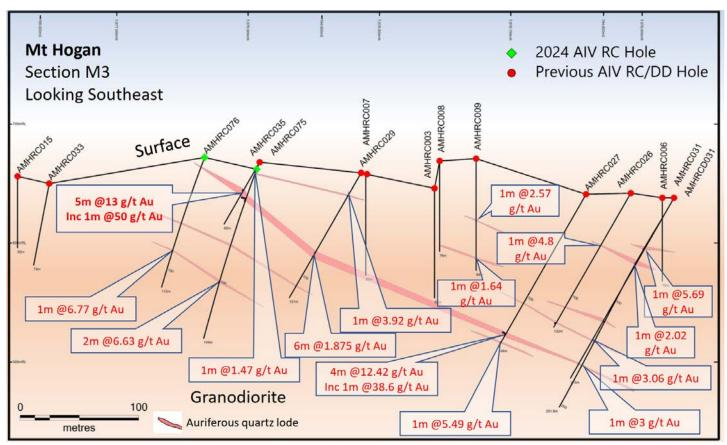


Figure 5. Mt Hogan Historic Gold Mine Cross Section M3

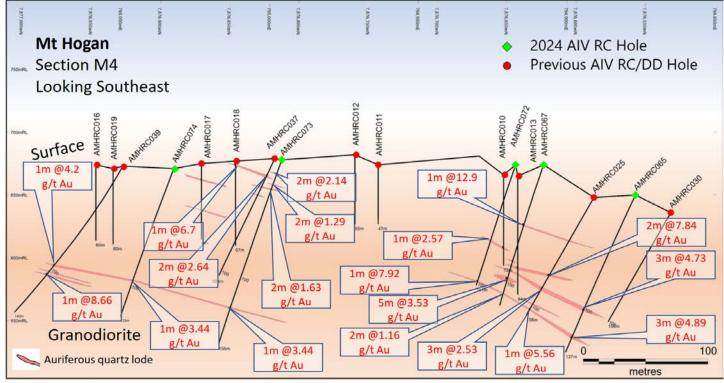


Figure 6. Mt Hogan Historic Gold Mine Cross Section M4



# GEORGETOWN GOLD AND CRITICAL METAL PROJECT – North Queensland (EPMs 27805, 27811, 27812, 28120, 28277& 28417 – ActivEX 100%)

During the quarter, the Company has been compiling all the historical data pertaining to the 6 exploration licences in conjunction with the merged geophysical open file data and has generated several high priority gold and base metal targets. The initial exploration program is planned for Q3 2025. Initial exploration will target surficial geochemical exploration across the high priority targets.

#### **Background Summary and Highlights**

The Georgetown Gold Project (Figure 1 & 7) is situated within the Proterozoic Etheridge Province in northeast Queensland, approximately 400km west-northwest of Townsville and 80km north of the Gilberton Gold Project. The project comprises six granted tenements for 504.29 km² with ActivEX Limited holding a 100% interest in all the tenements.

The Georgetown Project is in an area that is prospective for several metals, precious and base, in addition to critical metals (Cu, Ta, Nb, Co, Sn, W, Li and Mn) over a wide range of deposit styles. The initial evaluation of the Georgetown Project was focused on critical metals and gold potential, as evident by the numerous historical gold and silver workings. As a follow-up program to previous exploration results, geological mapping of the Digger Creek Prospect and rock chip has been completed and announced (ASX announcement "2KM Gold and Critical Mineral Trend defined at Georgetown" dated 19 June 2023).

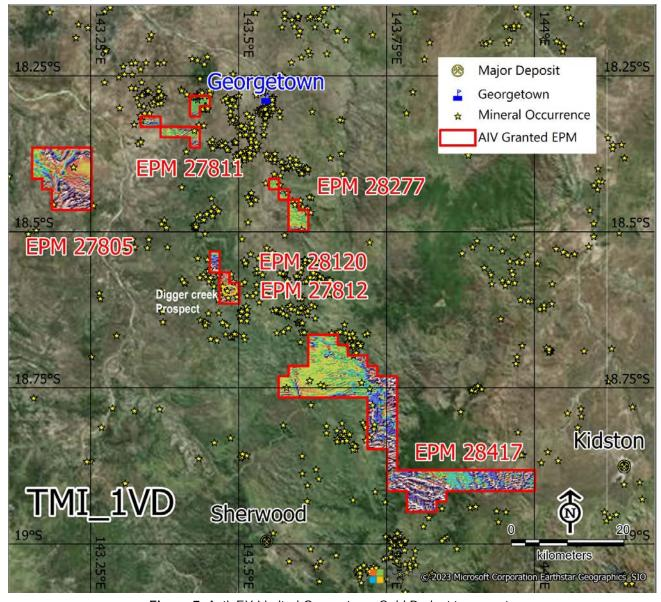


Figure 7. ActivEX Limited Georgetown Gold Project tenements



#### ESK COPPER AND GOLD PROJECT - Southeast Queensland

(EPMs 14937, 14079, 14476 and 16265 - ActivEX 100%)

The ESK project has several high priority porphyry copper and epithermal gold targets spread across all the tenements however as a non-core asset there has not been any significant on ground exploration for a while The Company has been re visiting the ground geophysical data (principally Induced Polarisation(IP)) and have defined several high priority chargeability targets at Booubyjan. The Company is in advance discussions with several gold and copper explorers who are too keen to increase their copper and gold footprint and will likely require a field visit to inspect the asset.

#### **Background Summary and Highlights**

The Esk Copper and Gold Project consists of four tenements EPM 14937 (Barambah), 14079 (Coalstoun), 14476 (Booubyjan) and 16265 (Blairmore), which comprise a total of 94 sub-blocks and encompass an area of 290.8 km² (**Figures 1 & 8**). ActivEX Limited holds 100% interest in all tenements. The Project is located in the New England Orogen in Southeast Queensland between the towns of Gayndah and Goomeri, 215 km due northwest of Brisbane (**Figure 1**). The prospects are situated at the intersection of the NNW trending Perry Fault zone (host to Mt Rawdon +2Moz gold deposit) and NE trending (Darling Lineament related) structures.

The Esk Copper and Gold project is host to mineralisation with similarities to many High-K Calcalkalic to Alkalic Porphyry copper-gold deposits, near-surface supergene copper deposits, as well as potential for breccia-pipe hosted gold-copper deposits.

Recent work by Rama has delineated four untested resistive/conductive porphyry targets within the Booubyjan from the Dipole-Dipole Induced Polarisation (DDIP) surveys with RC/Core drilling being considered to test these DDIP targets.

Re-processing of the 2001 and 2006 DDIP by Rama Geoscience at Booubyjan shows that the main Booubyjan porphyry complex is defined by a central resistive core with a strongly chargeable halo corresponding to the porphyry model of a silica-rich core and an alteration halo of clays and pyrite.

There was no field-based exploration in the March Quarter – The project is currently being reviewed by several interested parties.

2/3B Macquarie Street Sydney, NSW 2000



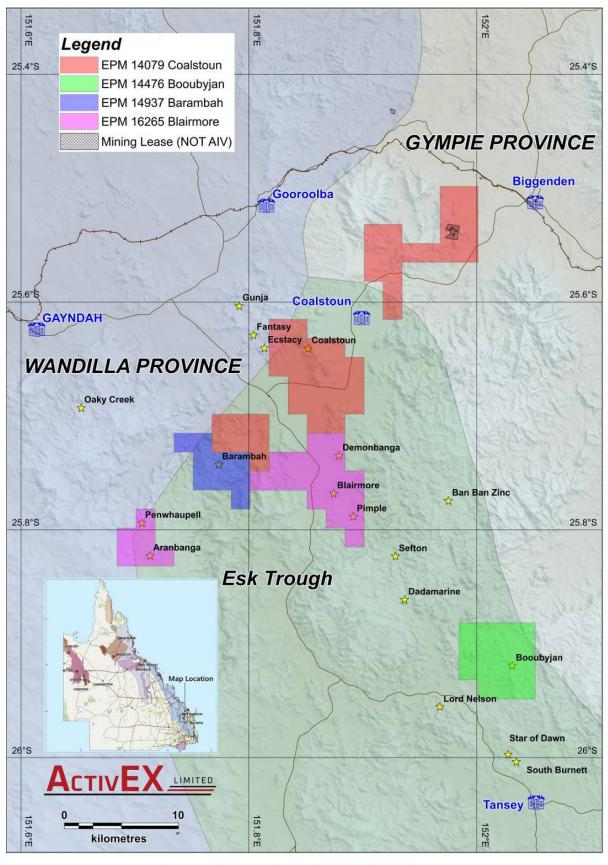


Figure 8. Esk Project showing the major projects and tenure.



### ARAMAC RARE EARTH ELEMENT PROJECT – Central Queensland (EPMs 28644 EPM28645) – ActivEX 100%

During the Quarter the Company finalised Notices of Entry (NOE's) with key landholders that will enable surface exploration to commence in June/July 2025. In addition, geophysical consultancy Total Seismic were engaged to complete a review of all historical seismic surveys across the Aramac and Ivy Leaf tenements and how the seismic survey data can be utilised in conjunction with historic deep drilling carried out by gas explorers. We are expecting notification from the Queensland Government regarding our CEI funding application for the proposed aerial aeromagnetic and radiometric survey across the Aramac and Ivy Leaf tenements.

#### **Background Summary and Highlights**

The project (EPM 28644 & EPM 28645) is located 880km northwest of Brisbane. The Company plans to explore for Rare Earth Elements ("REE") contained within the fine clay fraction of strandlines ("ionic clay style of deposit). Within the Aramac Project the Queensland Geological Survey has delineated the Cretaceous Wallumbilla Formation as containing "strandline accumulations" a subunit of the Cretaceous to Jurassic Eromanga Basin. The Aramac Project is located within the Eromanga Basin of Central Queensland (Figure 1, 9 & 10).

The Eromanga Basin is a large Mesozoic sedimentary basin in central and northern Australia. It covers parts of Queensland, the Northern Territory, South Australia, and New South Wales. The Eromanga Basin covers 1,000,000 km2 The basin comprises sandstone, siltstone, mudstone, coal and shale(clay). Within the Aramac Project, the Wallumbilla Formation (Figure 10) comprises marine grey mudstone (clay) and siltstone with minor interbeds of fine-grained glauconitic and calcareous sandstone, local thin limestone beds and heavy mineral strandline accumulations with the strandline accumulations.

During this quarter, the company received a petrological report from Mintex Petrological Solutions(MPS) relating to a sample collected from the Aramac Project. The sample is of a dark brown to black metasediment? which was considered to be locally gossanous and had elevated iron, manganese and base metal assays (*ASX announcements 20 June 2024 and 21 November 2024*). MPS confirmed that the sample is a "goethitic gossan with gossan clasts containing relic fine-grained quartz and chlorite".

Petrology Result: MPS carried out a thin-section analysis of the submitted sample:

"This sample is a goethitic gossan with possible extensional tension veins filled with black massive "psilomelane" (manganese mineral). Earthy goethite clasts contain relict fine grains of quartz and chlorite and are rimmed and brecciated by paragenetically later hematite" Dr Rownea Duckworth MPS (Company Internal Report). A gossan is potentially the surface expression of deeper sulphide mineralisation as evidenced by elevate zinc and cobalt assays.

Queensland Government Round 9 Cooperative Exploration Initiative (CEI):

ActivEX has submitted a proposal for a 100m-spaced aeromagnetic and radiometric survey across the Aramac Project. If successful, the Qld government will fully fund the fixed-wing survey, with successful applicants to be notified in March 2025. This survey aims to enhance our understanding of the tectonostratigraphic framework of the project area, providing critical insights to guide future exploration.

**Project Overview:** The Aramac Project has two primary targets:

- White to Light Grey Fine-grained sediments of the Wallumbulla Formation with REE Potential: Recent field work has delineated a 15km strike of light grey to white fine-grained sediments (siltstone/shale) exposed as part of a series of roughly N-S scarps up to 12m in height that form a prominent landscape feature. A total of 67 rock samples (including 3 soil samples) were scanned along the length of the scarp where access was permitted. The sediments were near flat lying with thin vertical limonite filled fractures limonite coating. A maximum TREO analysis of 2,794ppm was obtained with 14 samples being > 100ppm TREO. (ASX Announcement November 2024)
- Fine-grained iron-rich sediments of the underlying Ronlow Beds? with Base Metal Potential: A dark grey to black foliated (vertical) metasediment situated below the scarp is enriched in several elements especially iron (limonite?) and



locally has a structural fabric. A total of 5 rock samples were scanned with results shown below. (ASX Announcement November 2024)

Zn - 424ppm to 1,000ppm

Co - 264ppm and 1,112ppm

Ba - 177ppm to 713ppm

Fe - 39.01% to 49.57%

Mn - 676ppm to 1,624ppm

Nd - 263ppm

#### 2025/ 2026 Exploration Plans:

- **Finalisation of Notices of Entry (NOEs)**: Preparation and submission of NOEs to enable exploration activities to commence in 2025.
- **Fixed-Wing Aeromagnetic and Radiometric Survey**: A comprehensive survey covering 100% of the Aramac Project area, with 100m-spaced flight lines to enhance subsurface understanding.
- Phase 1 Exploration Activities: Initial exploration to include detailed geological and regolith mapping, as well as soil sampling, aimed at refining drilling targets.
- Broad-Spaced Aircore Drilling (2026): Planned drilling traverses across the Wallumbilla Formation/Ronlow Beds contact to test for rare earth element (REE) and base metal mineralisation.

Results from the reconnaissance exploration programme are shown in Figures 9 to 13.

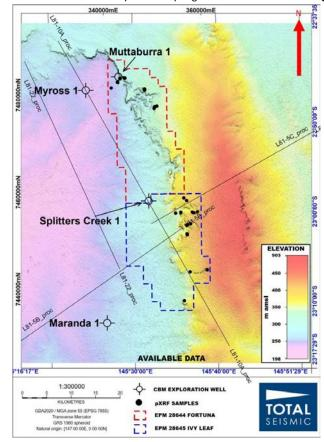


Figure 9. Aramac Project – Topographic base showing historic seismic lines and drillholes



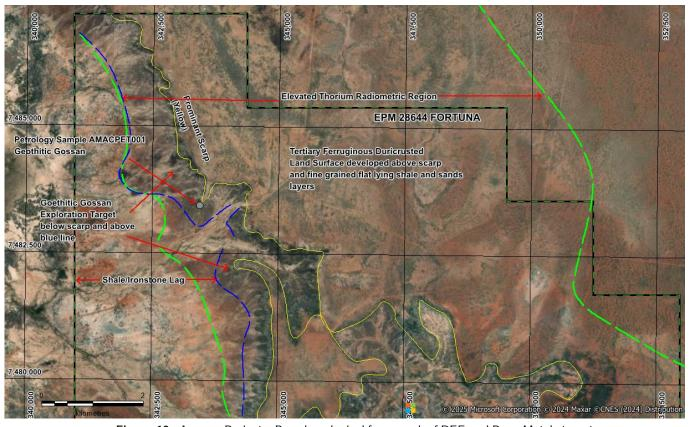


Figure 10. Aramac Project – Broad geological framework of REE and Base Metals targets



Figure 11. Aramac Project – Dunns Road surface sampling of the Base Metal and REE targets

2/3B Macquarie Street <sub>13</sub> (ASX: AIV) Sydney, NSW 2000 www.activex.com.au





**Figure 12**. REE Target - pXRF sampling of white weathered kaolinitic fine-grained sediments adjacent to the prominent scarp as shown in Figure 12



Figure 13. Base Metal Target - Outcropping fine-grained sedimentary rock of the Ronlow Beds with cleavage steeply dipping toward NE - strike NW-SE - yellow-ochre, black & brown limonite possibly derived oxidation of sulphides at depth. The petrology sample collected at this location (GDA2020 343440mE and 7483340mN Zone 55) and shown in Figure 11.

2/3B Macquarie Street 14 (ASX: AIV)
Sydney, NSW 2000 www.activex.com.au



## DOONKUNA RARE EARTH ELEMENT PROJECT – South Queensland (EPMA 29159 ActivEX 100 %)

During the Quarter have been further reviewing the distribution and lithological makeup of the Westgrove Ironstone Member and its location across the northern margin of the Surat and Eromanga Basins (Figure 14) with a view to expanding the Company's footprint.

#### **Background Summary and Highlights**

**Exploration Permits**: In 2024, ActivEX lodged an application for an Exploration Permit for Minerals in Central Queensland. The application has since been accepted, and the tenement has been officially named Doonkuna (EPMA 29159, **Figure 15**).

**Project Overview**: The Doonkuna Project comprises a high-priority geological target: the Westgrove Ironstone Member. This Early Triassic ferruginous sedimentary rock unit exhibits substantial potential for rare earth element (REE) mineralisation. The project's strategic emphasis on this formation highlights its significance as a key exploration opportunity within the broader context of REE resource development.

The Westgrove Ironstone Member predominantly consists of:

- Ferruginous sandstones and siltstones with high iron content, resulting from chemical precipitation and weathering processes.
- Laminated iron-rich horizons, often interbedded with claystones or mudstones.
- Hematite, goethite, and other iron oxides commonly form the primary matrix.

The Westgrove Ironstone Member, with its ferruginous nature, may have concentrated REEs through:

- Secondary enrichment during lateritic weathering in tropical to subtropical climates.
- Hydrothermal processes introducing REE-bearing fluids along fractures and faults.
- Potential REE-hosting minerals in the unit:
- Monazite (rich in light REEs such as cerium and lanthanum).
- Xenotime (rich in heavy REEs such as yttrium, dysprosium, and terbium).
- Bastnäsite or other carbonate REE minerals.

#### 2025 Exploration Plans:

- Desktop study involving review of all historical exploration and geological/regolith studies of satellite imagery to define the target stratigraphy.
- Submission of all required documents to the relevant stakeholders regarding our proposed exploration plans.
- Field-based geological traverses across the Westgrove Ironstone Member using the Company's Niton pXRF backed up with selected samples being sent to ALS for the full REE suite of elements.
- The initial phase of exploration will be followed by detailed geological/regolith mapping and soil sampling to define drilling targets.
- Broad-spaced aircore drilling traverses across the Westgrove Ironstone Member REE targets.
- Expand our exploration footprint across the Westgrove Ironstone Member



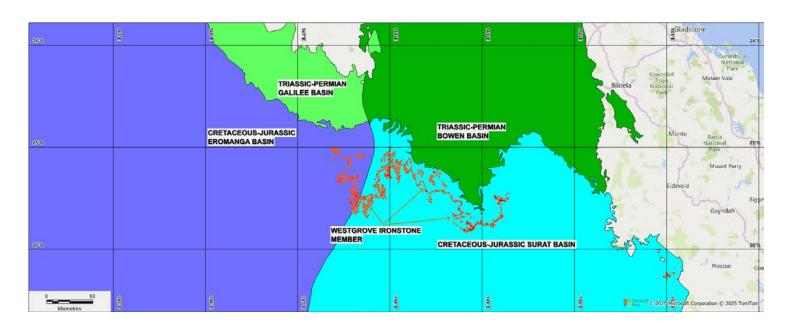


Figure 14 Location of the Westgrove Ironstone Member across the northern margin of the Surat and Eromanga Sedimentary Basins

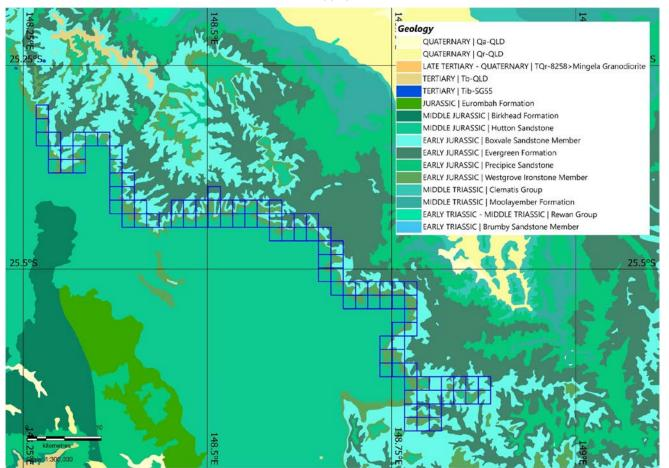


Figure 15. ActivEX Doonkuna Local Geological Setting – Note the tenement application is targeting the Westgrove Ironstone Member

2/3B Macquarie Street 16 (ASX: AIV)
Sydney, NSW 2000 www.activex.com.au



#### PENTLAND GOLD PROJECT - North Queensland

(EPM 14332 - ActivEX 49 %, Rockland Resources Pty Ltd 51%)

The Company is currently evaluating strategies to advance the Pentland Gold Project. This includes a comprehensive review of the work program and budget, alongside consideration of a potential divestment of the project.

#### **Background Summary and Highlights**

The Pentland Gold Project consists of tenement EPM 14332 (Pentland), which comprises a total of 39 sub-blocks and an area of 125 km² (**Figures 1 & 16**). The Project is located in the Charters Towers district of northern Queensland. The township of Pentland is located outside the tenement area, to the southeast of EPM 14332. The project contains 4 established prospects where ActivEX has carried out extensive ground-based surveys and these areas are drill-ready with a number of targets already identified. Outside of these areas, the project package is only lightly explored and significant potential remains.

The Pentland tenement encompasses much of the Cape River Gold and Mineral Field. Alluvial, deep lead and primary gold were discovered along the Cape River in 1867. Recorded production from the field was around 45,000 ounces (approximately 1400kg), but true production was considerably more as there is no record of the amount extracted by the Chinese miners, who were almost as numerous as Europeans during the productive years of the field in the late 1800s. Several areas within the Exploration Permit have seen small-scale mining since that time. The Pentland tenements cover an area in which a wide variety of mineralisation styles have been identified and worked in part, including quartz vein gold, alluvial, eluvial and deep lead gold, shear zone hosted gold, epithermal and porphyry-related gold, porphyry-related copper-molybdenum, and shear-breccia zone hosted Pb-Cu-Au.

Gold, copper, and molybdenum mineralisation is hosted in breccia zones containing diorite fragments in a vuggy quartz-sulphide matrix and steeply dipping, vuggy quartz-galena-sphalerite veins. The Company's JV partner, Rockland Resources has been methodically working through targets generated from magnetics, a compilation of historical data, zonation studies and integrated assessment.

Previous explorers have labelled the quartz veining epithermal and low temperature but anecdotal logging of the core by the author did not notice any epithermal textures. Instead suggesting that the hydrothermal alteration is of mesothermal nature and moderate sulphidation.

Further recommendations for future exploration probably downgrade the actual porphyry section of the prospect with low tenor base metal and gold seeming to be the norm both with PLJVDD001 and historically. The breccia system that was not intersected but targeted in PLJVDD001 on the other hand may be of some interest as higher tenor gold in surface and drilling samples and previous mining activity point to a different system and could potentially source economic mineralisation. The Company has ceased funding of the project and will dilute its equity position going forward.



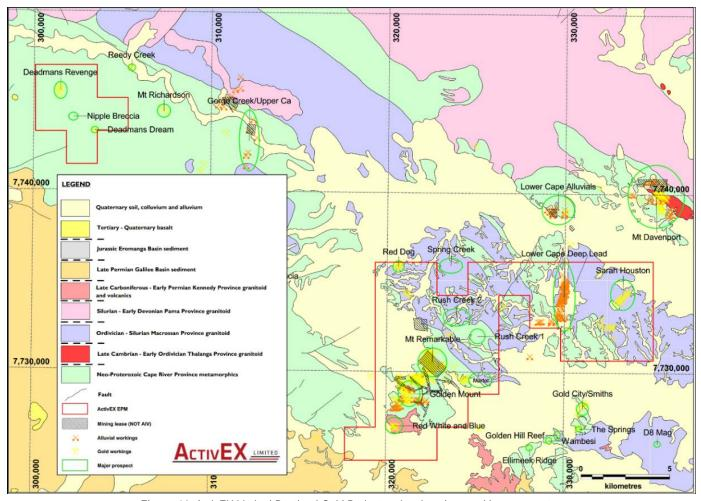


Figure 16. ActivEX Limited Pentland Gold Project regional geology and key prospects.

This announcement is authorised by the Board of ActivEX Limited

For further information contact:

Mr Mark Derriman, Managing Director



#### Appendix 1

#### Declarations under 2012 JORC Code and JORC Tables

The information in this report which relates to Exploration Results is based on information reviewed by Mr. Mark Derriman, who is a member of The Australian Institute of Geoscientists (1566) and Mr. Xusheng Ke, who is a Member of the Australasian Institute of Mining and Metallurgy (310766) and a Member of the Australian Institute of Geoscientists (6297).

Mr. Mark Derriman and Mr. Xusheng Ke have sufficient experience that is relevant to the style of mineralization and type of deposit under consideration and to the activities which they are undertaking to qualify as Competent Persons as defined in the 2012 Edition of the Australasian Code for Reporting of Exploration Results, Mineral Resources and Ore Reserves.

Mr. Mark Derriman and Mr. Xusheng Ke consent to the inclusion of their name in this report and to the issue of this report in the form and context in which it appears.

#### Previous Disclosure - 2012 JORC Code

Information relating to Mineral Resources, Exploration Targets and Exploration Data associated with previous disclosures relating to ActivEX Limited's Projects in this report has been extracted from the following ASX Announcements during the March Quarter 2024.

- ASX announcement titled "Mt Hogan High Grade Gold Drilling Results 21 January 2025.
- ASX announcement titled "Exciting Petrology Results from the Aramac Project 23 January 2025
- ASX announcement titled "ActivEX secures REE tenement in Central Queensland 29 January 2025

Copies of reports are available to view on the ActivEX Limited website: 'www.activex.com.au.' These reports were issued in accordance with the 2012 Edition of the JORC Australasian Code for Reporting of Exploration Results, Mineral Resources and Ore Reserves. The Company confirms that it is not aware of any new information or data that materially affects the information included in the original market announcements. The Company confirms that the form and context in which the Competent Persons' findings are presented have not been materially modified from the original market announcement.

2/3B Macquarie Street <sub>19</sub> (ASX: AIV)
Sydney, NSW 2000 www.activex.com.au



### Appendix 2 LICENCES STATUS

Pursuant to ASX Listing Rule 5.4.3 the Company reports as follows in relation to minerals tenements held at the end of the March 2025 quarter and acquired or disposed of during that quarter and their locations.

List of Exploration/Mining Tenements held by ActivEX Limited at 31st March 2025												
ACTIVEX LIMITED												
Project Name	Tenement Name	EPM(a)	Status	Granted	Expires	Holder	Details	Interest at start of quarter	Interest at end of quarter	Sub-blocks at start of quarter	Sub-blocks at end of quarter	Area_km2
Southeast Queensl	and										•	
Esk Copper & Gold	Barambah	14937	Granted	14-Mar-05	13-Mar-27	ActivEX Limited		100%	100.0%	9	9	27.84
	Booubyjan	14476	Granted	08-Jun-04	07-Jun-27	ActivEX Limited		100%	100.0%	15	15	46.34
	Blairmore	16265	Granted	04-Sep-07	03-Sep-27	ActivEX Limited		100%	100.0%	24	24	74.23
	Coalstoun	14079	Granted	23-Oct-03	22-Oct-26	ActivEX Limited		100%	100.0%	46	46	142.40
North Queensland												
	Mt Hogan	18615	Granted	19-Jun-13	18-Jun-28	ActivEX Limited		100%	24.5%	54	54	175.30
Gilberton Gold	Gilberton	18623	Granted	08-Apr-14	07-Apr-29	ActivEX Limited	JV with Gilberton Gold	100%	24.5%	29	29	94.02
	Gum Flat	26232	Granted	02-Feb-17	01-Feb-27	ActivEX Limited		100%	24.5%	17	17	55.17
	Split Rock	26307	Granted	06-Mar-17	05-Mar-27	ActivEX Limited		100%	24.5%	14	14	45.41
Georgetown Gold & Lithium	Cleanskin Creek	27805	Granted	26-Aug-21	25-Aug-26	ActivEX Limited		100%	100.0%	31	31	101.00
	Leichardt Creek	27811	Granted	30-Sep-21	29-Sep-26	ActivEX Limited	†	100%	100.0%	10	10	32.60
	Forsayth	27812	Granted	26-Aug-21	25-Aug-26	ActivEX Limited		100%	100.0%	5	5	16.28
	Nelson	28120	Granted	09-May-23	08-May-28	ActivEX Limited		100%	100.0%	2	2	6.51
	Stockman	28277	Granted	05-May-23	04-May-28	ActivEX Limited	1	100%	100.0%	7	7	22.80
	Bridle Track	28417	Granted	24-Aug-23	23-Aug-28	ActivEX Limited	1	100%	100.0%	100	100	325.10
Aramac REE	Fortuna	28644	Granted	23-May-24	22-May-29	ActivEX Limited		100%	100.0%	100	100	316.50
	lvy Leaf	28645	Granted	08-Oct-24	7-Oct-29	ActivEX Limited		100%	100.0%	100	100	316.00
Doonkuna REE	Doonkuna	29159	Application	N/A	N/A	ActivEX Limited		0%	100.0%	0	95	294.50
Pentland Gold	Pentland	14332	Granted	10-Dec-04	09-Dec-24	ActivEX Limited	JV with Rockland, renewal lodged	49%	49.0%	39	39	125.50
Total										602	697	2217.50